APPENDIX 1

Site Photographs of Expansion Areas and Vicinity

INTRODUCTION

During preparation of the Initial Study for the Fresno City College Parking and Facilities Expansion Project, multiple visits were made to the project site and its surrounding vicinity in order to effectively ascertain the aesthetic setting and potential effects of the project on the surrounding area. Presented here for reference are pictures of the project site and its vicinity which were taken on August 24, 2019 between the hours of 10:30 AM and 11:30 AM. The pictures focus on presenting the locations where the FCC campus would be expanded through development of the proposed project and the present conditions of these locations.

Each picture includes a description of the approximate location where it was taken, followed by an indication of its directional point-of-view (e.g. north, east, south, west). Street names mentioned in the descriptions include only the primary name of the street and omit words like "Avenue" which reference a type of street (e.g. Blackstone Avenue is simply referred to as "Blackstone").

Key for abbreviations of compass directions as used in descriptions:

- "N" means North
- "NE" means Northeast
- "NW" means Northwest
- "NNE" means North-Northeast
- "NNW" means North-Northwest
- "E" means East
- "ENE" means East-Northeast
- "ESE" means East-Southeast
- "S" means South
- "SE" means Southeast
- "SW" means Southwest
- "SSE" means South-Southeast
- "SSW" means South-Southwest
- "W" means West
- "WNW" means West-Northwest
- "WSW" means West-Southwest



West end of Yale, looking NW



West end of Yale, looking North



West end of Yale, looking NE



West end of Yale, looking E

West end of Yale, looking SE



San Pablo at Yale, looking W



San Pablo at Yale, looking SW



San Pablo at Yale, looking S



San Pablo near Cambridge, looking N



San Pablo near Cambridge, looking NW




San Pablo near Cambridge, looking W




Cambridge at FCC Lot "O", looking E



Cambridge at FCC Lot "O", looking S



Cambridge at FCC Lot "O", looking SSE



Glenn at Cambridge, looking SE



Glenn at Cambridge, looking S



Glenn at Cambridge, looking SW



Driveway of FCC Lot "O", looking NW



Driveway of FCC Lot "O", looking N



Driveway of FCC Lot "O", looking NE



Cambridge near west end of vacant lot, looking E



Cambridge near west end of vacant lot, looking SE



West end of vacant lot (close-up), looking SE



Cambridge at middle of vacant lot, looking SW



Cambridge at middle of vacant lot, looking S




Cambridge at middle of vacant lot, looking SE



Cambridge at east end of vacant lot, looking SW



Cambridge at duplex, looking S



Cambridge at east side of duplex, looking SW



Cambridge at east side of duplex, looking WSW



Cambridge at east side of duplex, looking W



SW Corner of Blackstone and Cambridge, looking SW



NE Corner of Blackstone Ave. and Cambridge Ave., looking W



NE Corner of Blackstone Ave. and Cambridge Ave., looking SW



NE Corner of Blackstone Ave. and Cambridge Ave., looking SSW



SW Corner of Blackstone Ave. and University Ave., looking N



SW Corner of Blackstone Ave. and University Ave., looking NW



SW Corner of Blackstone Ave. and University Ave., looking $\ensuremath{\mathsf{W}}$